#### Chapter 5 - Tourist-Oriented Directional Sign (TODS) Panels

O01 GENERAL. These Rules and Regulations are set forth to adopt the requirements of Sections Neb.Rev.Stat. §§39-207 through 39-211, Neb.Rev.Stat. and the federal requirements governing the erection and maintenance of Tourist-Oriented Directional Sign (TODS) panels within the right-of-way of Rural Conventional Roads in the State of Nebraska. The requirements set forth by the Federal Highway Administration when authorizing the installation of Tourist-Oriented Directional Sign (TODS) panels within the public right of way are to provide travelers with the business identification and directional information for businesses (including seasonal agricultural products), services and activities, the major portion of whose income or visitors are derived during the normal business season from motorists not residing in the immediate area of the business or activity. They are to provide a service to the traveling public and not to provide an advertising medium for businesses. They are intended for use only on Rural Conventional Roads and shall not be used on freeways and interchanges on expressways. All references to Nebraska Revised Statutes refer to the most recently published Reissue or Supplement.

002 DEFINITIONS: For the purpose of these Rules and Regulations the following definitions are provided:

<u>002.01</u> "Activity Plaque" <u>shall mean means</u> a sign that displays the identification of a specific qualified activity or business, the distance to the activity, and the directional arrow, and forms a part of a Tourist-Oriented Directional Sign (TODS) panel.

<u>002.02</u> "Agent" shall mean means a person, corporation, or business that enters into a contract with the Department of Roads for the purpose of operating the Tourist-Oriented Directional Signing (TODS) Program.

<u>002.03</u> "Annual Fee" shall mean means the fair market rental value of the sign site and any cost associated with the fabrication, erection, maintenance or servicing of Tourist-Oriented Directional Signs, such costs or criteria therefore being established by contract.

002.04 "Conforming Advertising Devices" shall mean means those devices that have been lawfully erected, as described under Neb.Rev.Stat. 39-1320.02 §§39-213 through 39-1320.15 39-226 and the Rules and Regulations Title 410, Chapter 3, section 002, Control of Advertising in Areas Adjacent to the Highway Beautification Control System.

002.05 "Department" shall mean means the State of Nebraska Department of Roads.

<u>002.06</u> "Directional Advertising Device" shall includes includes, but is not limited to: advertising devices containing directional information about public places owned or operated by federal, state or local governments or their agencies, publicly or privately owned natural phenomena, historic, cultural, scientific, educational, and religious sites; and areas of natural scenic beauty or naturally suited for outdoor recreation, deemed to be in the interest of the traveling public. Such devices shall conform to standards promulgated by the Department pursuant to Neb.Rev.Stat. <u>39-1320.06</u> §39-215, which standards shall conform to the national policy.

<u>002.07</u> "District Office" shall mean means the headquarters for any one of the eight geographical subdivisions of the Nebraska Department of Roads.

- Chapter 5 Tourist-Oriented Directional Sign (TODS) Panels (Continued)
  - 002.08 "Erect" shall mean means construct or allow to be constructed.
  - <u>002.09</u> "Expressway" shall mean means a divided arterial highway for through traffic with full or partial control of access which may have grade separations at intersections.
  - <u>002.10</u> "FHWA" shall mean means the Federal Highway Administration, the U.S. Department of Transportation.
  - 002.11 "Federal Authority" refers to 23 USC 109(d), 315, and 402(a); 49 CFR 1.48(b); and federal requirements.
  - <u>002.12</u> "Gore" shall mean means the area immediately beyond the divergence of two traveled ways, bounded by the edges of those traveled ways.
  - <u>002.13</u> "Freeway" shall mean means a divided arterial highway designed primarily for through traffic with full control of access and with grade separations at all intersecting road crossings, including all interchanges and approach and exit roads thereto.
  - <u>002.14</u> "Highway" shall mean means the entire width between the boundary limits of any street, road, avenue, boulevard, or way which is publicly maintained when any part thereof is open to the use of the public for purposes of vehicular travel.
  - 002.15 "Highway Miles" shall mean means the distance in miles calculated by traveling on any highway, as opposed to air miles.
  - 002.16 "Illegal Sign" shall mean means a device erected that does not comply with the requirements of Neb.Rev.Stat. 39-1320.02 §§39-213 through 39-1320.15 39-226 and the Rules and Regulations Title 410, Chapter 3, Section 002, Control of Advertising in Areas Adjacent to the Highway Beautification Control System.
  - <u>002.17</u> "Immediate Area" shall mean means within a 40-mile radius (air miles) as determined by the post office postal address of the visitor.
  - <u>002.18</u> "Interchange" shall mean means a grade-separated intersection with one or more turning roadways for travel between any of the highways radiating from and forming part of such intersection.
  - <u>002.19</u> "Intersection" <u>shall mean means</u> the area embraced within the prolongation or connection of the lateral curb lines or, if there are not lateral curb lines, the lateral boundary lines of the roadways of two or more highways which join one another at, or approximately at, right angles or the area within which vehicles traveling upon different highways joining at any other angle may come in conflict. When a highway includes two roadways thirty feet or more apart, then every crossing of each roadway of such divided highway by an intersecting highway shall be regarded as a separate intersection. In the event such intersecting highway also includes two roadways thirty feet or more apart, then every crossing of two roadways of such highways shall

Chapter 5 - Tourist-Oriented Directional Sign (TODS) Panels (Continued)

be regarded as a separate intersection. The junction of an alley with a highway shall not constitute an intersection.

- 002.20 "Interstate Highway System" shall mean means any highway included as a part of the Dwight D. Eisenhower National System of Interstate and Defense Highways established by the Federal Aid Highway Act of 1956, as amended, and defined in Title 23 of the United States Code and any other subsequent acts of Congress.
- <u>002.21</u> "Local Authority" shall mean means every county, municipal, and other local board or body having power to enact laws, rules or regulations relating to traffic under the Constitution of Nebraska and the laws of the state and generally including the directors of state institutions, the Nebraska Game and Parks Commission, and all natural resources districts with regard to roads not a part of the state highway system and within the limits of such institution, of an area under Nebraska Game and Parks Commission control, or of an area owned or leased by a natural resources district, but outside the limits of any incorporated city or village.
- <u>002.22</u> "MUTCD" refers to the Manual on Uniform Traffic Control Devices and the Nebraska Supplement thereto, adopted in the Rules and Regulations, Title 411, Chapter 1, section 001.01, <u>adopted</u> pursuant to <u>Section Neb.Rev.Stat.</u> §60-6,118 <u>Neb.Rev.Stat.</u>, and found on <u>Nebraska Department of Roads' website</u>, <a href="http://nebraskatransportation.org/traffeng/mutcd.htm">http://nebraskatransportation.org/traffeng/mutcd.htm</a>.
- $\underline{002.23}$  "Maintenance"  $\underline{\text{shall mean}}$   $\underline{\text{means}}$  to preserve, keep in repair, continue or replace a TODS Panel/Activity plaque.
- <u>002.24</u> "Major Portion of Income or Visitors" <u>shall mean means</u> a percentage of the annual income derived from the activity or visitors to the activity during the normal season of the activity. Sales from the use of catalogs, brochures, etc., which do not result in the purchaser's presence at the business or activity site shall be excluded from the computation of what constitutes a major portion of income or visitors.
  - 002.24A Major portion of income or visitors shall be is subdivided as follows:
    - 002.24A1 Businesses Open Seasonally: 50% of the annual income or visitors to the activity.
    - 002.24A2 Businesses Open All Year-Around: 30% of the annual income or visitors to the activity.
- <u>002.25</u> "Municipality" shall mean means a political entity of the State of Nebraska having corporate status and engaged in exercising some of the functions of government in a limited locality.
- 002.26 "Neb.Rev.Stat." shall mean means Nebraska Revised Statutes, as amended.
- 002.27 "Nonconforming Advertising Device" shall mean means a sign which was lawfully erected, but which does not now comply with the provisions of the State Law or State Rules and Regulations.

#### Chapter 5 - Tourist-Oriented Directional Sign (TODS) Panels (Continued)

- <u>002.28</u> "Normal Season and Normal Business Season" shall mean means the period of the year the activity, business, or service is continuously open to the public.
- <u>002.29</u> "Official Traffic Control Device" shall mean means all signs, signals, markings, and devices placed or displayed by authority of the public body or official having jurisdiction, for the purpose of regulating, warning, or guiding traffic.
- <u>002.30</u> "Owner" shall mean means the holder of title or the holder of a leasehold estate or other interests from the owner of real property.
- <u>002.31</u> "Qualified Tourist-Oriented Activity" shall mean means businesses, services and activities the major portion of whose income or visitors are derived during the normal business season from motorists not residing in the immediate area of the activity and meeting the criteria established by these Rules and Regulations.
- <u>002.32</u> "Responsible Operator" shall mean means a person or Agent other than an owner who operates a qualified activity and who has authority to enter into agreements relevant to matters covered by these Rules and Regulations.
- <u>002.33</u> "Retroreflective" shall mean means when light rays strike a surface and are redirected directly back to its source. It is the most commonly used means of making signs visible to the driver at night.
- <u>002.34</u> "Roadway" shall mean means that portion of a highway improved, designed, or ordinarily used for vehicular travel, exclusive of the berm or shoulder. In the event the highway includes two or more separate roadways, "roadway" refers to any such roadway separately but not to all such roadways collectively.
- <u>002.35</u> "Route" shall mean means particular roads which collectively assist motorists in reaching their destination(s).
- 002.36 "Rural and Rural Area" shall mean means an area outside the limits of any municipality.
- <u>002.37</u> "Rural Conventional Road" <u>shall mean means</u> all highways and streets which comprise the designated state highway system, further described as 1) all highways or streets outside the limits of any municipality, exclusive of freeways and interchanges on expressways, and 2) all highways or streets within municipalities having a population of forty thousand people or less, exclusive of freeways and interchanges on expressways.
- 002.38 "Seasonal Closure" shall mean means when an activity is not open to the public for more than 14 continuous days.
- <u>002.39</u> "Seasonal Plaque" shall mean means a plaque that must be removed or covered during certain portions of the calendar year based upon seasonal closures of the activity.

Chapter 5 - Tourist-Oriented Directional Sign (TODS) Panels (Continued)

- <u>002.40</u> "State Signing Standards" shall mean means those drawings and specifications published and adopted for use by the Department.
- <u>002.41</u> "Symbol" shall mean means the standard designs used in preference to word messages and are as shown in the MUTCD and the Standard Highway Signs booklet and Markings book, published by the U.S. Department of Transportation and found on its website, http://mutcd.fhwa.dot.gov.
- 002.42 "Tourist" shall mean means motorists not residing in the immediate area of the activity.
- <u>002.43</u> "Tourist-Oriented Directional Sign (TODS) Panels" shall mean means a traffic control device located within the right-of-way of Rural Conventional Roads bearing separately affixed Activity plaques (not to exceed four) which provides specific directional information to qualified activities.
- <u>002.44</u> "Trailblazers" shall mean means supplemental guidance signs providing directional information from the Rural Conventional Road to a particular activity.
- 002.45 "Urban Area" shall mean means the area inside the limits of any municipality.
- 002.46 "Visible" as used in Neb.Rev.Stat. 39-1320.06, 39-1320.07 and 39-1320.09 §§39-215, 39-216 and 39-220 in reference to advertising signs, displays, or devices, shall mean means the message or advertising content of such sign, display, or device is capable of being seen without visual aid by a person of normal visual acuity. A sign shall will be considered visible even though the message or advertising content may be seen but not read.

#### 003 ELIGIBILITY REQUIREMENTS

- 003.01 The eligibility requirements are applicable to all TODS panels and Trailblazers erected.
- <u>003.02</u> The tourist-oriented activity, before qualifying to appear on a TODS panel, shall provide the Department or Agent with a written assurance of its conformity with all Federal and State laws relating to discrimination based on race, creed, color, sex, national origin, ancestry, political affiliation, religion and its conformity with the Americans with Disabilities Act (ADA). If the activity violates any of such laws, it shall lose its eligibility to appear on a TODS panel.
- 003.03 Any activity that has erected an advertising sign that does not comply with the requirements of Neb.Rev.Stat. 39-1302.2 §§39-213 through 39-1320.15 39-226 and the Rules and Regulations Title 410, Chapter 3, section 002, Control of Advertising in Areas Adjacent to the Highway Beautification Control System shall not be eligible to be identified on any of the TODS panels until all illegal signs are removed or brought into conformity with the law.

Chapter 5 - Tourist-Oriented Directional Sign (TODS) Panels (Continued)

- 003.04 The activity also shall not have an official traffic control device which directs motorists to its business.
- <u>003.05</u> Tourist-oriented directional activity plaques shall include, but not be limited to, signs giving directions to recreational, historical, cultural, educational, or entertainment activities. In addition, unique or unusual commercial or nonprofit activities will also qualify. Each activity shall meet all the eligibility requirements.
- <u>003.06</u> The activity, service or business (including seasonal agricultural products) must derive the major portion of their its income or visitors during the normal business season from motorists not residing in the immediate area of the business or activity. A one-year initial grace period will be allowed for those activities without sufficient records to support the requirements of section 002.24.
- <u>003.07</u> The activity, service or business must have obtained all required approvals or licenses from the State or local agencies having jurisdiction, including permits or ordinances for the erection of Trailblazer signs, when necessary.
- <u>003.08</u> The activity must be open to the public during the normal season of the activity at least eight hours per day, five days per week, except that if the activity is a winery, the winery shall be open at least 20 hours per week. The business week must include a Saturday or a Sunday.
- <u>003.09</u> The activity shall be conducted in an appropriate building or area. It shall not be conducted in a building principally used as a residence unless there is a convenient and well-marked entrance, except that a "Bed and Breakfast" activity shall be excluded from this requirement.
- 003.10 An activity which requires more than three Trailblazer signs shall not qualify for a TODS panel.
- 003.11 Location of the Activity
  - 003.11A The activity or site may be located in a rural area or urban area.
  - <u>003.11B</u> The activity or site must be located within five road miles of the highway, as measured from the gore of the intersection to the nearest point of intersection of the driveway of the qualified activity and the highway.
  - <u>003.11C</u> An activity which is located more than five and less than 15 miles from a Rural Conventional Road may request a waiver from the Department in order to apply for space on a TODS panel. The waiver may be given at the discretion of the Department where the business provides a tourist service different from those located within five miles of the intersection, where it is not located within five miles of another Rural Conventional Road and where no other directional signing is available for the activity.

Chapter 5 - Tourist-Oriented Directional Sign (TODS) Panels (Continued)

<u>003.11D</u> An activity located on property contiguous to a Rural Conventional Road shall be eligible for straight ahead signing on that Rural Conventional Road only at the intersection nearest to the business. The activity must be located within the distance required by section 003.11B.

<u>003.11E</u> Signing for activities in the ahead direction shall be considered only when there is signing for a similar facility in either the right or left direction. The legend AHEAD in appropriate letter size may be used in lieu of directional arrows. The determination for ahead signing shall be made by the Department.

#### 004 TOURIST-ORIENTED DIRECTIONAL SIGN PANELS

#### 004.01 Location

<u>004.01A</u> The location of other official traffic control devices shall at all times take precedence over the location of TODS panels. The signs may be located laterally outside the normal longitudinal alignment of other traffic control signs, but within the right-of-way.

004.01B Not more than three TODS panels shall be installed on the approach at any intersection.

<u>004.01C</u> One TODS panel shall accommodate all activity plaques for the left-turn direction and one TODS panel will accommodate all Activity plaques for the right-turn direction, except as noted in Section 004.02B.

<u>004.01D</u> One TODS panel for the straight ahead direction shall be allowed per direction of travel, as provided in sections 003.11D and 003.11E. When a TODS panel for the ahead direction is allowed, the TODS panel shall be located to the far right corner of the intersection and shall not obstruct the driver's view of other official traffic control devices.

<u>004.01E</u> The exact location of TODS panels shall be approved by the Department.

004.01F Advance Signing ("1/2 Mile" or "Next Right or Left") may be installed in special circumstances. # Advance signing shall be limited to those situations where sight distance, intersection vehicle maneuvers or other vehicle operating characteristics require advance notification of the activity to reduce vehicle conflicts and improve highway safety. The determination of whether advance signing will be allowed, shall be made by the Department. (Illustrations 5 and 6)

<u>004.01G</u> The intersection approach TODS panel shall be erected a minimum of 200 feet from the intersection except that the ahead sign, if used, shall be located to the far right corner of the intersection and shall not obstruct the view of traffic control devices.

#### Chapter 5 - Tourist-Oriented Directional Sign (TODS) Panels (Continued)

<u>004.01H</u> Advance Signing, when used, shall be located approximately 1/2 mile from the intersection with 800 feet between the TODS panels. In the direction of traffic, the order of Advance Signing shall be for facilities to the left, right and ahead.

<u>004.011</u> Spacing between each TODS panel shall be not less than 200 feet, or more than 500 feet. Spacing between a TODS panel and an official traffic control device shall be not less than 200 feet.

#### 004.02 Order of Display

 $\underline{004.02A}$  In the direction of traffic when approaching an intersection where more than one TODS panel is located, the order of TODS panels shall be:

004.02A1 First, activities signed for the left-turn direction.

004.02A2 Second, activities signed for the right-turn direction.

004.02A3 Third, far right corner of the intersection, activities signed for the AHEAD DIRECTION.

<u>004.02B</u> Where the total number of Activity plaques to both the right and left are four or less, they may be combined on one TODS panel. When approved Activity plaques are attached to one TODS panel, the order of the Activity plaques will be:

004.02B1 Top - activities signed for the left-turn direction.

<u>004.02B2</u> Bottom - activities signed for the right-turn direction.

<u>004.02C</u> To the extent consistent with other requirements of this section, Seasonal plaques shall occupy the bottom position in a multiple plaque installation. In the event a TODS panel installation contains more than one Seasonal plaque, the plaque serving the business that has the shorter business season during the calendar year shall have the lower position. When a Seasonal plaque is removed or remounted the remaining plaques shall be repositioned to prevent gaps in the TODS panel.

#### 004.03 TODS Panel Design

<u>004.03A</u> TODS panels shall consist of one heading plaque with the legend TOURIST ACTIVITIES and from one to four Activity Plaques. The design shall conform to the requirements of the <u>current adopted MUTCD</u> and these Rules and Regulations. (Illustrations 1 and 2)

Chapter 5 - Tourist-Oriented Directional Sign (TODS) Panels (Continued)

#### 004.04 TODS Material

<u>004.04A</u> Heading plaques and Activity plaques shall be fabricated from extrusheet aluminum panels, of the width and length required, conforming to the Standard Specifications for Type B signs, and individually attached to the sign supports. Reflective sheeting with legend and any logo should be affixed directly to the individual extrusheet panels.

<u>004.04B</u> Reflective sheeting shall be high quality Type III, IV, VII or XI Reflective Sheeting and shall comply with ASTM designation D <u>4956-95</u> <u>4956-09</u>. Type-III Reflective sheeting shall be applied with mechanical equipment in accordance with the manufacturer's specifications.

 $\underline{004.04C}$  All aluminum shall be treated before applying the reflective sheeting according to the reflective sheeting manufacturer's specifications.

#### 004.05 Structural Supports

004.05A TODS panels shall be mounted on wood or steel posts which conform to the latest edition of the Nebraska Department of Roads Standard Specifications for Highway Construction, sections 1071.02 and 1075.06. Wood posts shall be 4"x4" or 4"x6" as required. All 4"x6" wood posts shall be drilled to be breakaway as shown in Illustration 12. Steel posts for TODS panels shall be heavy weight, heavy mass, black or dark green "U" channel or may be galvanized square tube posts and shall incorporate a breakaway design approved by the Federal Highway Administration.

#### 004.06 TODS Panel and Trailblazer Locations

<u>004.06A</u> Rural Areas - The edge of the signs shall be located a minimum of 15 feet from the travelled lane and five feet above the pavement edge. At intersections, signs located less than 100 feet from the cross road shall be mounted seven feet above the pavement edge.

<u>004.06B</u> Urban Areas - Signs shall be set back at least six feet from the roadway edge where possible, except when conditions inhibit placement of this distance then the minimum distance shall be two feet. In curbed areas, the setback shall be measured from the back of curb. In non-curb sections, the edge of the signs shall be a minimum of six feet from the travelled lane. All signs in urban areas shall be mounted seven feet above the ground level or pavement edge whichever is higher.

<u>004.06C</u> Tree Pruning - Trees or other herbaceous material which obscure TODS panel or Trailblazer sign message shall be pruned to the top elevation of such panel or sign for a distance of 200 feet in advance of such panel or sign. The jurisdiction having authority over the right of way in which the panel or sign is being placed shall be responsible for the pruning activities.

Chapter 5 - Tourist-Oriented Directional Sign (TODS) Panels (Continued)

<u>004.06D</u> Underground Utilities and Services - The activity and/or the agent shall fully acquaint themselves with the requirement pertaining to any moving or excavation of earth material, and they shall hold harmless the State of Nebraska or its entities. When moving and excavating earth material, the digger must call the Diggers Hotline of Nebraska at 1-800-331-5666.

#### 005 ACTIVITY PLAQUES

- <u>005.01</u> Each activity shall be limited to one Activity plaque for each direction of travel to that activity on the conventional road.
- <u>005.02</u> The content of the legend shall be limited to the identification of the activity, the distance to the activity, and the directional arrow. Legends shall not contain promotional advertising.
- <u>005.03</u> Times of operation may be included in the legend only if deemed to be necessary for the convenience of the motorist. This determination shall be made by the Department and shall be final. When times of operation are allowed, they must be incorporated into the two lines of legend.
- <u>005.04</u> Nationally approved symbols for services may be incorporated as alternates to word messages. Standard General Service symbols (section 2H), and white Recreational and Cultural Interest Area symbols (section 2D), as displayed in the <u>current adopted MUTCD</u>, may be used to indicate a general class of business.
- <u>005.05</u> Logos for specific businesses may also be used. The logo shall be reproduced in the colors and general shape consistent with customary use, and any integral legend shall be in proportionate size. No logos shall be permitted that resemble official traffic control devices in any manner.
- 005.06 When symbols or logos are used, they must be contained entirely within the border of the Activity plaque. If used with a word legend, the symbol or logo shall be placed to the left of the word legend. Activity plaques shall be designed and fabricated in accordance with specifications that will be made available to the applicant by the Department or Agent.

#### 005.07 Design

- <u>005.07A</u> Sign sizes shall be as specified in the <u>current adopted</u> MUTCD and these Rules and Regulations. All edges shall be smooth and free of burrs.
- <u>005.07B</u> The Activity plaques shall be rectangular in shape and have a blue background with a white legend and border. Each plaque shall be allowed a maximum of two lines of legend and may include one symbol if desired. The legend shall be white on a blue background.
- <u>005.07C</u> The size of the Activity plaques in rural areas shall be 72 inches wide, and 24 inches high. In urban areas, they shall not be less than 48 inches wide and 18 inches high nor more than 72 inches wide and 24 inches high. All physical dimensions shall be exact.

#### Chapter 5 - Tourist-Oriented Directional Sign (TODS) Panels (Continued)

<u>005.07D</u> The legend on Activity plaques on major highways in rural areas shall be in letters and numerals at least six inches in height, and in urban areas six inches in height, except that in urban areas they may be either six inches or four inches in height, depending on the Activity plaque size used in section 005.07C.

<u>005.07E</u> Heading plaques and Activity plaques shall be fabricated from extrusheet aluminum panels, of the width and length required, conforming to the standard specifications for Type B Signs, and individually attached to the sign supports. Reflective sheeting with legend and any logo shall be affixed directly to the individual extrusheet panels.

#### 006 TOURIST-ORIENTED DIRECTIONAL TRAILBLAZER SIGNS

<u>006.01</u> Trailblazer signs shall be required at all intersections where the direction of the route changes or where it might be questionable as to which highway to follow.

006.02 No TODS panel shall be erected until adequate Trailblazers, as determined by the Department, are in place off the State Highway System.

#### 006.03 Order of Display

006.03A Trailblazer signs shall be erected in the same order as TODS panels.

#### <u>006.04</u> Design

<u>006.04A</u> Sign sizes, including the border, if any, shall be as specified in the MUTCD and these Rules and Regulations. The corners of the signs shall be trimmed to conform to the required radius as shown in Illustration 9. All edges shall be smooth and free of burrs.

#### 006.05 Material

<u>006.05A</u> Trailblazer signs shall be fabricated from a single sheet of minimum thickness 0.10 aluminum of alloys 6061-T6 or 5052-H38.

#### 006.06 Structural Supports

 $\underline{006.06A}$  Trailblazer signs shall be mounted on wood or steel posts which conform to the requirements for Type "A" Signs as shown in Illustrations 11 and 12.

Chapter 5 - Tourist-Oriented Directional Sign (TODS) Panels (Continued)

# 007 COORDINATION OF SPECIFIC INFORMATIONAL AND BUSINESS (LOGO) SIGNS AND TOURIST-ORIENTED DIRECTIONAL SIGN (TODS) PANELS

<u>007.01</u> If TODS panels and Specific Informational and Business (Logo) signs are to be installed at the same intersection, the Logo signs, presently existing or having the potential to exist within the ensuing two years, will have the higher priority for the first four sign placement positions emanating from the intersection, as defined in the Rules and Regulations, Title 411, Chapter 4, section 004.01, Specific Informational and Business (Logo) Signs.

007.02 TODS panels will have the right to occupy the fifth and sixth sign placement positions, determined as defined in <u>Chapter 4</u>, section 004.01, cited above. However, if the Department and its Agent for the Logo program determine and agree, in writing, that any of the second through fourth positions can be relinquished, TODS panels may occupy these positions.

007.03 TODS panels and Logo signs shall not be intermingled or combined on the same sign structure.

#### 008 ADMINISTRATIVE

<u>008.01</u> The Department or the Agent shall give one public notice of intent to erect TODS panels at an intersection 30 days prior to accepting requests to place Activity plaques on the signs. Said notice of intent shall be published in a legal newspaper of the county or counties where the signs will be erected. Said notice shall specify from whom applications may be requested, and where or to whom said applications must be submitted for consideration.

#### 008.02 Application

 $\underline{008.02A}$  Written requests for space on the TODS panels shall be submitted to the Department or the Agent.

008.02B All requests must be made by the owner or responsible operator of a qualified activity.

<u>008.02C</u> A maximum of four Activity plaques each for the left-turn direction, right-turn direction and for the ahead direction will be available at any location.

<u>008.02D</u> In the event that the requests to place Activity plaques on TODS panels exceeds the available space, the following criteria shall be used to determine the allocation of spaces on TODS panels:

008.02D1 In all instances, those activities nearest to the intersection will be given priority.

008.02D2 The first four applications received from qualified activities shall be selected to place their Activity plaque on the TODS panel if said applicants meet the criteria set forth in these

#### Chapter 5 - Tourist-Oriented Directional Sign (TODS) Panels (Continued)

regulations. The applications may be received by either the Agent or the Department headquarters in Lincoln, Nebraska, whichever is designated in the public notice required in section 008.

<u>008.02D3</u> Once the maximum number of activities are posted on the TODS panels at an intersection, other similar type activities closer to the intersection shall have priority over the first applicant. The first applicant shall have the right to occupy his or her space for one year from the date of installation or rental period.

#### 008.03 Audit

008.03A At the request of the Department or Agent, the owner or responsible operator of an activity must provide any information and/or documentation available to the owner or responsible operator which demonstrates that the activity derives the major portion of its income or visitors during the normal business season from motorists not residing in the immediate area of the activity. The owner or responsible operator of the activity shall keep, maintain, and make such information and/or documentation available for inspection and audit at any time, following reasonable notice, after an application for a TODS panel has been submitted. The records may include, but are not limited to, guestbooks, attendance records, license plate numbers, tax receipts, and credit card receipts.

#### 008.04 Maintenance

<u>008.04A</u> The Department or Agent shall repair or replace within four weeks after damage occurs, any TODS panels that are destroyed or damaged by act of God or vehicle accident.

<u>008.04B</u> The Agent shall be responsible for washing all TODS panels and Activity plaques on an annual basis or at any time the reflectorized facing becomes dull.

<u>008.04C</u> The Agent shall be responsible for conducting an inspection annually on any breakaway mechanism for dirt or other obstruction that may interfere with the breakaway mechanism. All bolts shall be loosened and retorqued to proper specification.

<u>008.04D</u> The Agent shall be responsible for the cost of the relocation of TODS panels for highway improvements and shall complete the relocation within 60 days after notification that the sign must be removed.

#### 008.05 Removal of Activity Plaques and Covering Seasonal Activity Plaques

<u>008.05A</u> The owner of any Activity plaque must be notified by certified mail a minimum of 30 days in advance of the removal of his or her plaque for any cause.

008.05B Activity plaques may be covered or removed for any of the following:

Chapter 5 - Tourist-Oriented Directional Sign (TODS) Panels (Continued)

008.05B1 Failure to pay rental fee.

008.05B2 Owning signs, leasing a sign, or leasing space on signs that are in conflict with the Rules and Regulations, Title 410, Chapter 3, section 002, Control of Advertising in Areas Adjacent to the Highway Beautification Control System.

<u>008.05B3</u> Failure to meet the minimum requirements as set forth in the state statutes, these Rules and Regulations, and as provided under section 003.

008.05B4 Repeated delinquency as to any of the aforesaid violations.

<u>008.05C</u> If an activity is closed due to fire, accident, remodeling or other emergencies for more than seven, but not more than 90 days, then the Agent shall have the Activity plaque covered to prevent inconveniencing the traveling public. The business shall not lose its priority or be required to reapply prior to the normal expiration of its contract. Extensions of time beyond 90 days may be granted in such case where insurance claims or financial arrangements require additional time. However, an owner who, due to his or her own negligence, fails to open within the 90-day period may lose his or her right to occupy the TODS panel.

<u>008.05D</u> The Agent shall be responsible for covering, or removing and subsequently reinstalling, the Activity plaque for activities operated on a seasonal basis within five working days of the activities' closure. Where all of the activities on a TODS panel are closed, the entire sign, including posts, shall be removed or the entire sign panel can be covered. In addition, all Trailblazer signs shall be removed or covered.

<u>008.05E</u> Sign and panel covers shall be constructed of opaque and reasonably substantial material, bearing no advertising or readable message, and be fastened in such a manner that wind and normal weather conditions will not dislodge, tear, or permit fluttering of the covering. Lost, torn, vandalized, or unsightly coverings shall be replaced as soon as weather and road conditions permit.

#### 008.06 Fees for TODS Panels

008.06A The fee for placing Activity plaques on TODS panels shall include, but not be limited to: the fair market rental value of the sign site; fabrication, erection, maintenance or servicing of TODS panels and Activity plaques; removal or covering Activity plaques; other costs associated with the program, and when applicable, reasonable profit for the Agent operating the program. An additional fee shall be charged for required Trailblazer signs. The fee for each space on the TODS panel shall be the same to for all activities, except seasonal activities. The annual fee paid by the seasonal activity may be reduced by the ratio that the number of full or partial months that the facility is closed to the public usage bears to the number of months in a year, but the resulting fee shall be not less than 50% of

Chapter 5 - Tourist-Oriented Directional Sign (TODS) Panels (Continued)

the annual fee. The lease agreement shall be for a term of not less than one year, nor more than five years. It shall specify the cost of Trailblazer signs and the covering of Seasonal plaques and other information that is necessary.

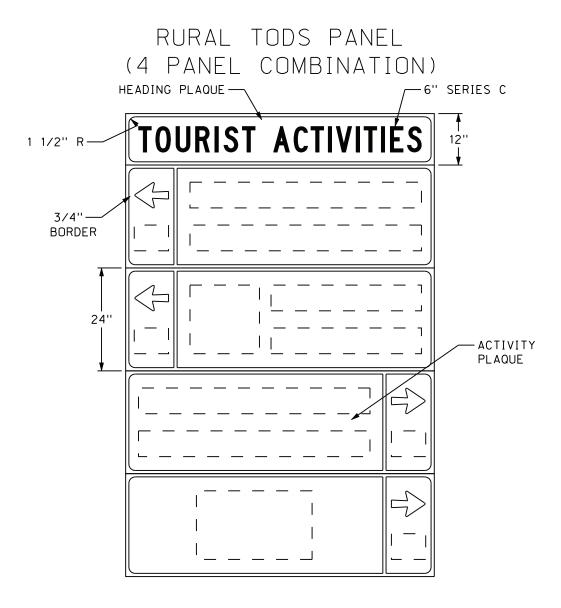
008.07 Oversight of the Agent by the Department

<u>008.07A</u> The Department shall review all proposed locations for TODS panels to determine if there is a conflict with existing signs or future sign installations. The Department may make spot checks of the leases with the applicant, check activities for compliance with state statutes and these regulations, and make such audits as may be necessary.

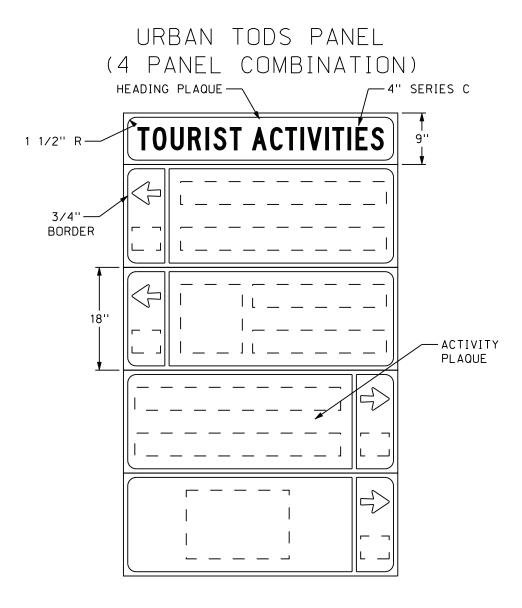
#### **ANNOTATION**

Title 411 Chapter 5 Enabling Legislation 39-207 through 39-211 Neb. Rev. Stat.

Chapter 5 - Tourist-Oriented Directional Sign (TODS) Panels (Continued)



Chapter 5 - Tourist-Oriented Directional Sign (TODS) Panels (Continued)

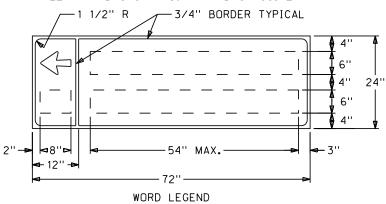


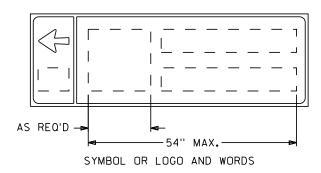
Chapter 5 - Tourist-Oriented Directional Sign (TODS) Panels (Continued)

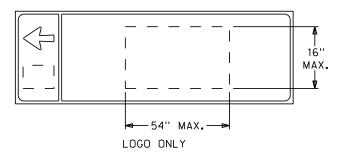
Illustration 3

# TODS ACTIVITY PLAQUES

(RURAL STANDARD DESIGN)
LEFT HAND SHOWN RIGHT HAND OPPOSITE





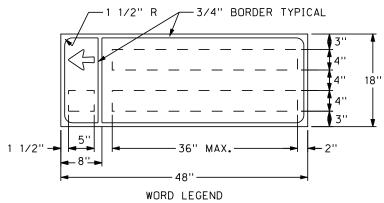


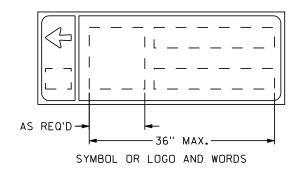
Chapter 5 - Tourist-Oriented Directional Sign (TODS) Panels (Continued)

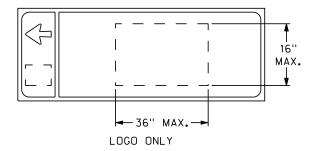
#### Illustration 4

## TODS ACTIVITY PLAQUES

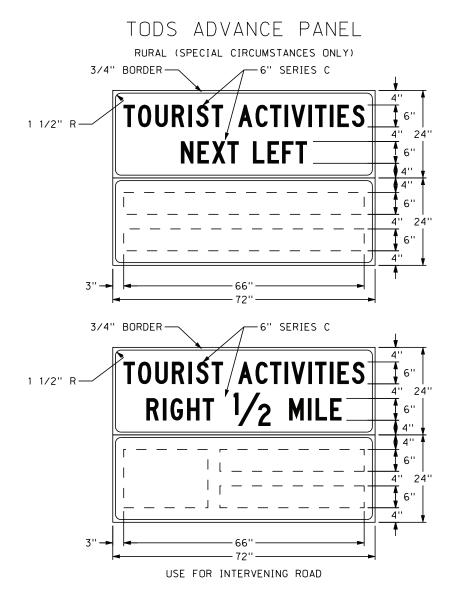
(URBAN STANDARD DESIGN)
LEFT HAND SHOWN RIGHT HAND OPPOSITE



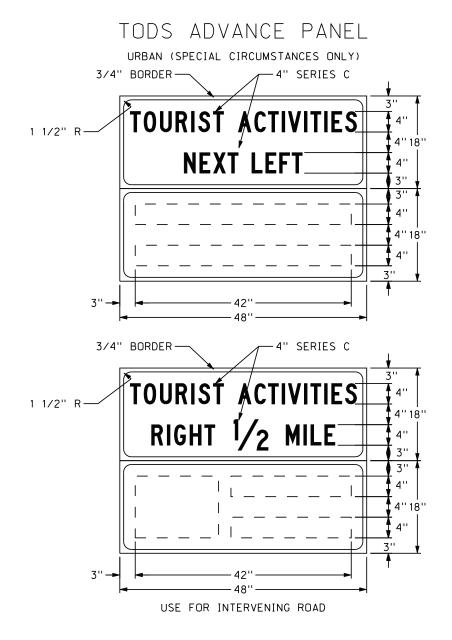


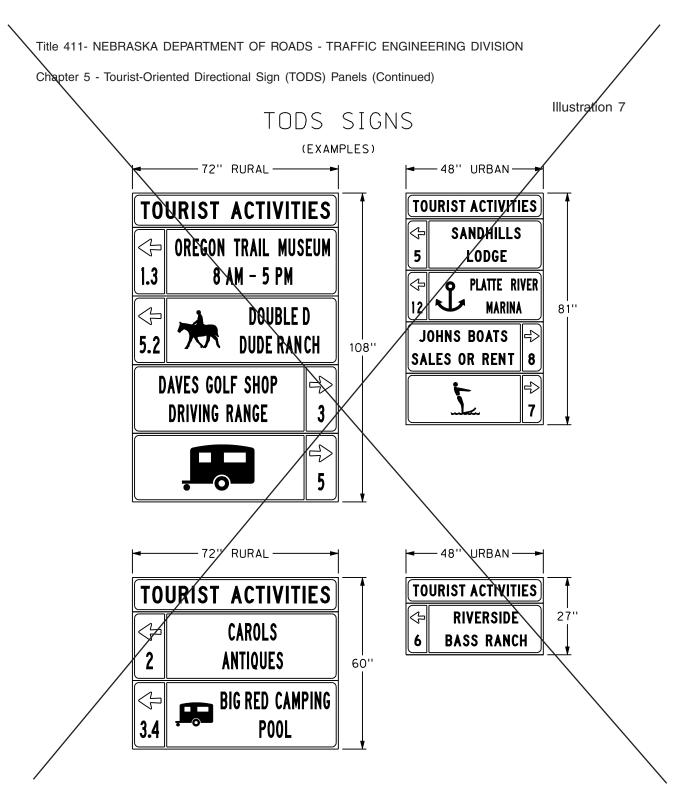


Chapter 5 - Tourist-Oriented Directional Sign (TODS) Panels (Continued)



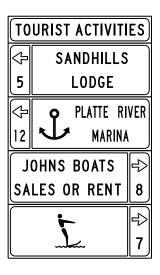
Chapter 5 - Tourist-Oriented Directional Sign (TODS) Panels (Continued)



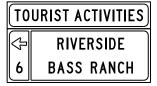


Chapter 5 - Tourist-Oriented Directional Sign (TODS) Panels (Continued)





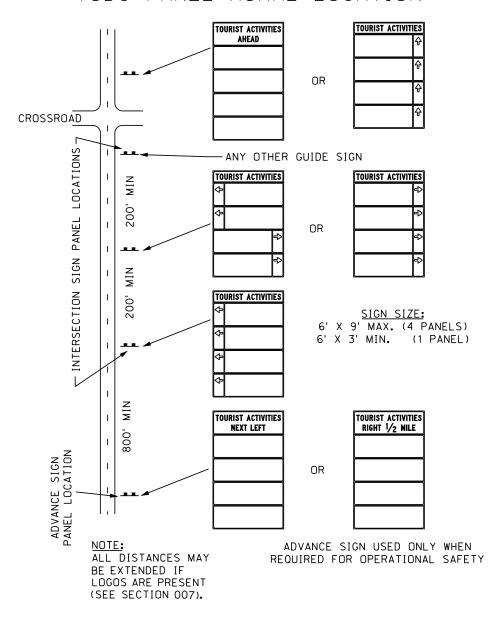




Chapter 5 - Tourist-Oriented Directional Sign (TODS) Panels (Continued)

Illustration 8

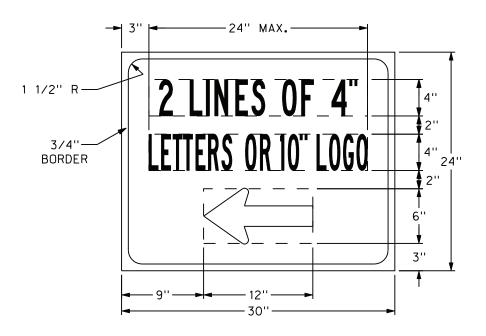
### TODS PANEL RURAL LOCATION



Chapter 5 - Tourist-Oriented Directional Sign (TODS) Panels (Continued)

Illustration 9

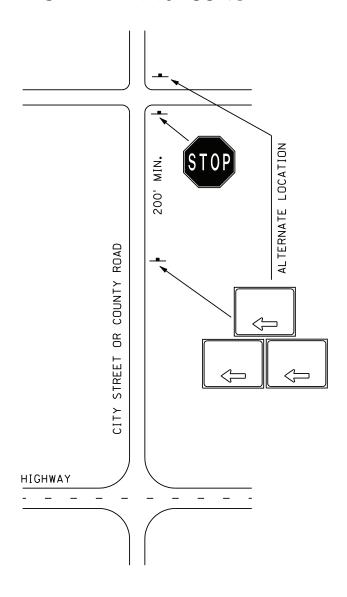
# TODS TRAILBLAZER SIGN



Chapter 5 - Tourist-Oriented Directional Sign (TODS) Panels (Continued)

Illustration 10

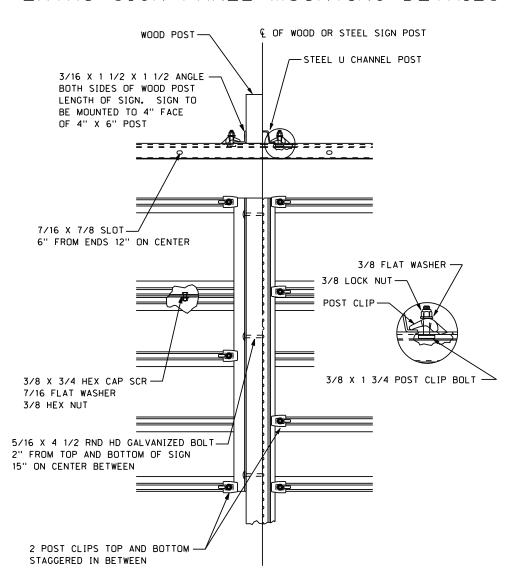
# TODS TYPICAL TRAILBLAZING FOR ATTRACTIONS

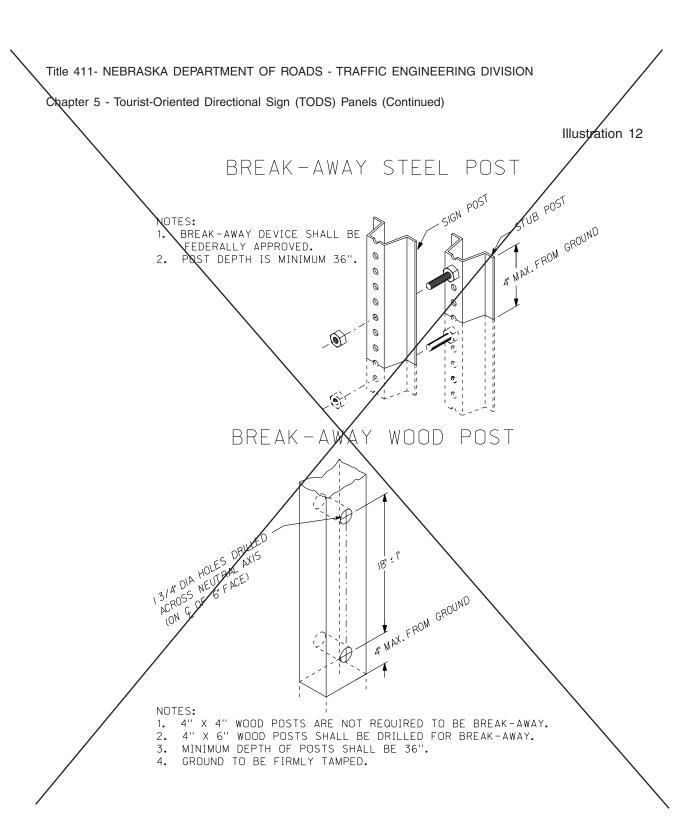


Chapter 5 - Tourist-Oriented Directional Sign (TODS) Panels (Continued)

Illustration 11

## EXTRU SIGN PANEL MOUNTING DETAILS

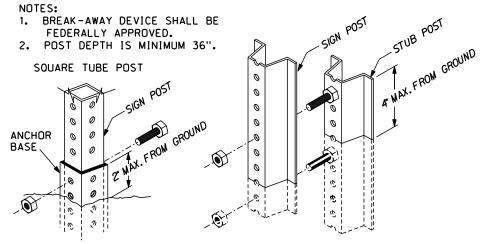




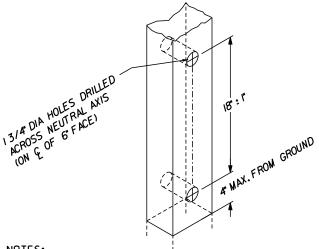
Chapter 5 - Tourist-Oriented Directional Sign (TODS) Panels (Continued)

Illustration 12

## BREAK-AWAY STEEL POST



#### BREAK-AWAY WOOD POST



#### NOTES:

- 1. 4" X 4" WOOD POSTS ARE NOT REQUIRED TO BE BREAK-AWAY.
- 4" X 6" WOOD POSTS SHALL BE DRILLED FOR BREAK-AWAY.
  MINIMUM DEPTH OF POSTS SHALL BE 36".
- 3.
- GROUND TO BE FIRMLY TAMPED.